

Offering Memorandum

Exclusively Listed by Mote and Associates, Inc.



EXECUTIVE SUMMARY

Offering Highlights3

PROPERTY INFORMATION

PROPERTY PHOTOS AND MAPS

Property and Area Maps.....9-13

All information has been obtained from a source deemed reliable but is not guaranteed, and broker makes no warranties of any kind with respect to accuracy of such information. All square footage and acreage is based on information obtained from county data records.

Table of Contents



PROPERTY SUMMARY

Address 100 Lake Ridge Parkway, Cedar Hill, TX 75104 and

1313 Anderson Road, Cedar Hill, TX 75104

Price 100 Lake Ridge Parkway: \$422,698.50 (\$2.25 SF)

1313 Anderson Road: \$1,172,440.50 (\$1.75 SF)

Property Specs 100 Lake Ridge Parkway—+/-4.31 acres

1313 Anderson Road—+/-15.38 acres

Location Located on Mansfield Road at the intersection of Lake

Ridge Parkway. Approximately 3.5 miles from Highway 67

Utilities: Utilities available, see utility map on page 6. Please

confirm with the City of Cedar Hill

Zoning Planned Development (details on following pages)

Mote & Associates is pleased to offer the opportunity to acquire two parcels of land located in Cedar Hill near Joe Pool Lake, and adjacent to arguably the most prominent neighborhood in the city, Lake Ridge at Joe Pool Lake, with median household income within 1 mile of subject property at \$116,071, per CoStar. Both Parcels are zoned Planned Development and feature frontage on Lake Ridge Parkway/Mansfield Road (+/-7,923 vehs/day). There is not a current site plan submitted to the city. 1313 Anderson is a +/-15.38 acre tract and a 100 Lake Ridge is a +/-4.31 acre tract of land. The tracts can be purchased together or separately.

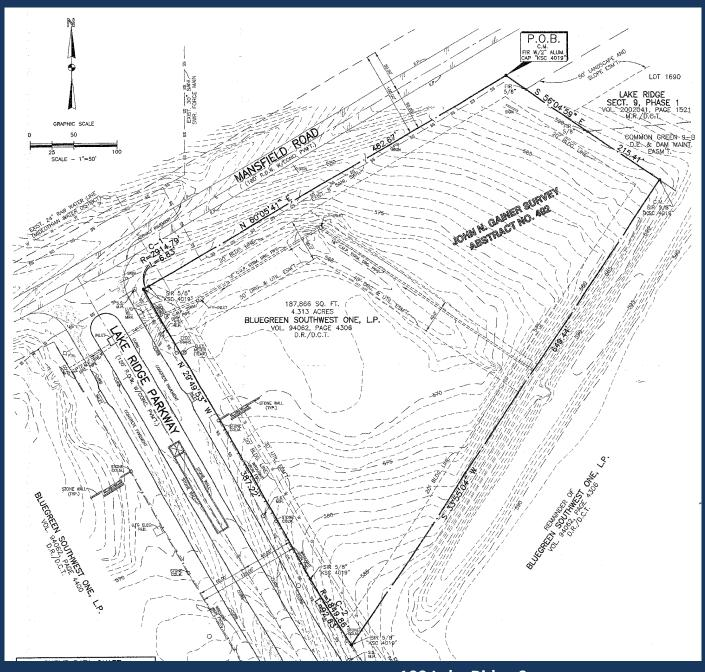
See the following pages for regulations and restrictions regarding the planned development. The full Planned Development ordinance can be obtained from the listing agent. Ideal use for these parcels will most likely be for upscale office development and select retail developments. After conversations with the city, we believe that select single family developments may be possible as well. Please contact the city of Cedar Hill to schedule a meeting with any questions.

Both tracts have utilities available, as shown on the attached utility map. See the attached surveys for lot lines and easements affecting the property. High quality survey can be obtained from the listing agent.

Cedar Hill is located Southwest of Dallas, also known as "Best Southwest," which includes Duncanville, Cedar Hill, DeSoto, and Lancaster. Southwest Dallas's vacancy rate compares favorably to submarkets with a similarly heavy concentration of $1\ \&\ 2$ Star and 3 Star inventory, such as Grand Prairie and Garland.

Offering Highlights





100 Lake Ridge Survey

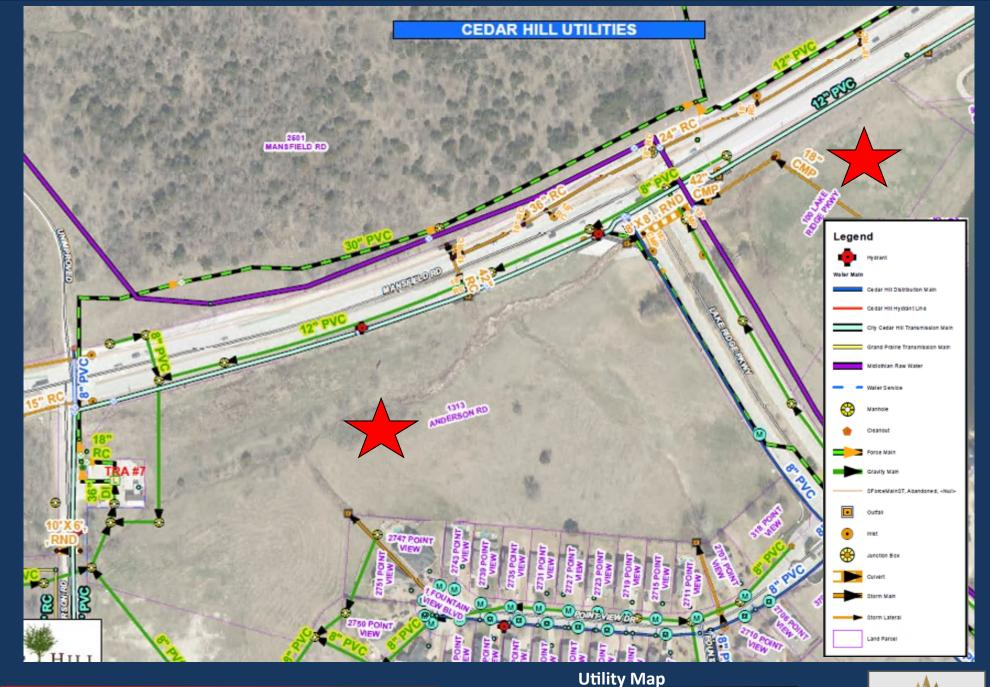
100 Lake Ridge Pkwy. & 1313 Anderson Rd. Cedar Hill, TX 75104





100 Lake Ridge Pkwy. & 1313 Anderson Rd. Cedar Hill, TX 75104





100 Lake Ridge Pkwy. & 1313 Anderson Rd. Cedar Hill, TX 75104



SECTION 5. SITE PLAN

A Site Plan shall be submitted and approved by the Planning & Zoning Commission before or with the approval of a preliminary or final plat of property within the Planned Development. Said site plan shall, at a minimum, contain the information required by section 3.19.8 of the Cedar Hill Zoning Code. Unless waived by the City Council, an application for Site Plan approval shall be accompanied by a letter from an Architectural Review Committee created by the City Council stating that the Committee has reviewed the proposed site plan, building design and architecture. The report shall also state whether the Committee supports the design as shown and what alterations, if any, the Committee is seeking.

SECTION 6. AUTHORIZED LAND USES

The land uses authorized within this planned development are limited to only those uses specified in Exhibit "A".

SECTION 7. MAXIMUM INTENSITY

The maximum floor area on any lot within this Planned Development District shall not be greater than 35% of the lot area.

SECTION 8. DEVELOPMENT STANDARDS

The site plan shall, at a minimum, contain the information required by section 3.19.8 of the Cedar Hill Zoning Code and shall comply with all the standards and requirements contained in Exhibit "A" attached hereto.

SECTION 9. CURRENT ZONING DISTRICT STANDARDS

Except for the standards specifically stated in Exhibit "A" contained herein, all the zoning standards of the City of Cedar Hill, as here and after may be amended, shall apply to this Planned Development.

SECTION 10. VARIABLE STANDARDS

- 1. The City Council may, upon the recommendation from the Planning and Zoning Commission, require a Traffic Impact Analysis.
- 2. No development plan shall be required.

SECTION 11. OPEN SPACE

Consolidated open space shall be required in the form of buffering adjacent to platted single-family developable lots and as buffering between the street right-of-way and off-street parking areas as specifically stated in Exhibit "A".

SECTION 12. AMENITIES

Amenities shall be provided in the form of enhanced architecture, pitched roofs and landscaping as specifically stated in Exhibit "A".

SECTION 13. ADDITIONAL CONDITIONS

No additional conditions shall be required with this Planned Development provided the subject property is developed in accordance with the concept plan and standards contained here.

- (d) Yard, lot, and space regulations.
 - (1) Front yard. The minimum front yard is 20 feet.
 - (2) Side and rear yard. The minimum side and rear yard is 10 feet.
 - Floor area. No single building may contain more than 30,000 square feet of floor area. Excluded from the calculation of floor area are all areas within omitted wall lines that are used solely for the following:
 - pedestrian traffic wherever located, including plazas and seating areas (no portion of this area, however, may be used for storage or sales); and
 - (ii) outside dining.
- (e) Height. No structure shall exceed 35 feet, as measured from the grade of the structure to one-half of the height of the gable or parapet (excluding architectural features).
- (f) Hours of operation. The hours of operation for all uses except restaurants, convenience stores and gasoline and fueling stations are limited to the hours between 6:00 a.m. and 10:00 p.m. The hours of operation for restaurants, convenience stores and gasoline and fueling stations shall be between 6:00 a.m. and midnight.
- (g) Masonry Requirement. All new buildings in this PD District shall have a similar finish. Ninety percent (90%) of all street facing facades of all new buildings (excluding doors and windows) shall be finished in one or more of the following (or similar) materials:
 - Brick, stone, cast stone, rock, stucco, marble, granite or similar simulated masonry materials.
 - (2) Glass with less than twenty percent (20%) reflectance. Visible reflectance is the percentage of available visible light energy reflected away from the exterior surface of the class
- h) Stone Requirement. The preference is that the facades of all buildings in the PD consist of Austin stone or a similar stone material. However, at least a minimum of 15% of the front facade must be finished in stone, Austin stone or simulated stone materials in order to establish a local architectural theme for the area.
- (i) Accent Materials. In addition, the following accent materials may be allowed up to 10% of the masonry requirement of a facade, excluding all windows, doors, and glass construction materials:
 - (1) Standing seam metal,
 - (2) Tile,
 - Split-face block.
- j) Side and Rear Facades. Side and rear facades shall be finished in a similar color and texture as the main front facade of the building.

*Full ordinance can be obtained from listing agent or from the CoStar listing.

Planned Development Ordinance



Accessory Building Structure (Non-residential) • C

Agricultural

Alcoholic Beverage Sales & Consumption (C)

Animal Boarding (Indoor)

Antenna (Non-Commercial)

Antique Shop

Any Incidental and/or Occasional Uses (C)

Appliance Repair

Aquarium

· Armed Services Recruiting Center

Art Dealer

Art Gallery

Artist Studio

• Auto Financing & Leasing (Indoor) (C)

Auto Supply Store for New & Rebuilt Parts

• Automatic Teller Machines (ATM's)

• Automobile Driving School

Bakery (Retail)

Bank

• Barber Shop (Non-College)

• Batching Plant (Temporary)

Beauty Shop (Non-College)

• Bed & Breakfast Inn or Facility

• Bike Sales and/or Repair

Book or Stationery Store

• Building Material Sales (C)

Cabinet Shop (C)

CafeteriaCandy, Cigars and Tobaccos, Retail Sales Only

Child Day Care (Business)

Church/Place of Worship

Civic Club

Clinic

• College and/or University

Communication Equip. Install and/or Repair - No Ou

Hill Zoning Code.

Community Center

Computer Sales

Confectionery Store (Retail)

Consignment Shop

Contractor's Temporary On-Site Construction Office

• Convenience Store with or without Gas Sales

Credit Agency

• Credit Unions

Curtain cleaning shop having an area of not more that

Dance/Drama/Music Schools (Performing Arts)

• Day Camp (C)

• Department Store

Dinner Theater

Drapery Shop

• Drug, Drug Proprietors, Druggist, Sundries

• Earth Satellite Dish (3'>10' in diameter) Sales (C)

Earth Satellite Dish (Private, less than 3' in diameter)

Electric Substation

Electrical Goods, Retail Sales Only

• Electrical Transmission Line (C)

• Emergency Care Clinic

Exterminating Company, Retail

Film Developing and Printing

• Financial Services (Advice/Invest)

· Fire Station

Florist

· Food or Grocery Store

· Franchised Private Utility

• Fraternal Organization

Funeral Home (C)

• Furniture Sales (Indoor)

Garden Shop (Inside Storage)

Gasoline and Fuel Sales

• Gas Transmission Line (C)

Governmental Building

Groceries/Related Products

Group Day Care Home (C)

Handicraft Shop

Hardware Store

• Health Club (Physical Fitness)

Home Improvement Center

• Hotel or Motel (C)

Insurance agency offices

Karate School

Laundry/Dry Cleaning (Drop Off/Pick Up)

Library

Loan Agency

Main uses permitted. All uses shown below are authorized uses within this PD District. Uses marked with a "C" are authorized uses with this Planned Development District provided a Conditional Use Permit is first issued by the City Council; pursuant to Section 3.20 of the Cedar

Locksmith

• Mailing Service (Private)

Major Appliance Sales (Indoor)

Meat Market, Retail Sales Only

Membership Sports

• Micro Brewery (Onsite Mfg. & Sales) (C)

Monastery/Convent (C)

Motorcycle Shop

Museum

Needlework Shop

· Non-Profit Activities by Church

Office for all professions and businesses

Park and/or Playground

Pet Shop

• Philanthropic Organization

Phone Exchange/Switching Station (C)

· Photo Studio

Photocopying/Duplicating

Photographers or Artists Studio

Piano and Musical Instruments, Retail Sales Only

Plant Nursery (Retail Sales/Outdoors)

Plumbing shop, retail sales only

Police Station

Post Office (Governmental)

Real Estate Offices

Recreational Club (Members Only) (C)

Rectory/Parsonage

Restaurant

Retail store other than listed (C)

• Retail store with gasoline as an associated use (C)

Sales Center for Residential Subdivisions

Savings and Loan

School, K through 12 (Private)

School, K through 12 (Public)

Security Systems Installation Company (C)

Seed Store (C)

Shoe Repair

• Skating Rink (C)

Snack Bars/Vending Machines on land (outside) (C)

Studios for dance, music, drama, health

Swimming Pool (Public/Private)

Tailor Shop

Telemarketing Agency (C)

Temporary Outdoor Retail Sales/Commercial Promotion (C)

• Theater (C)

• Tool Rental (Indoor Storage) (C)

· Travel Agency

Travel Bureau or Travel Consultant

Utility Distribution Line

Vacuum Cleaner Sales and Repair

Laundry/Dry Cleaning (Drop Off/Pick Up)

Library

Loan Agency

Locksmith

Mailing Service (Private)

Major Appliance Sales (Indoor)

Meat Market, Retail Sales Only

Membership Sports

Micro Brewery (Onsite Mfg. & Sales) (C)

Monastery/Convent (C)

Motorcycle Shop

Museum

Needlework Shop

New Desert Astistics has Change

Non-Profit Activities by Church

Office for all professions and businesses

Park and/or Playground

Pet Shop

Philanthropic Organization

Phone Exchange/Switching Station (C)

Photo Studio

Photocopying/Duplicating

Photographers or Artists Studio

Piano and Musical Instruments, Retail Sales Only

Plant Nursery (Retail Sales/Outdoors)

Plumbing shop, retail sales only

Police Station

Post Office (Governmental)

Real Estate Offices

Recreational Club (Members Only) (C)

Rectory/Parsonage

Rectory/Fa

 Restaurant

• Retail store other than listed (C)

• Retail store with gasoline as an associated use (C)

Sales Center for Residential Subdivisions

Sales Center for I

Savings and Loan

• School, K through 12 (Private)

School, K through 12 (Public)

• Security Systems Installation Company (C)

Seed Store (C)

Shoe Repair

Skating Rink (C)

Snack Bars/Vending Machines on land (outside) (C)

· Studios for dance, music, drama, health

Swimming Pool (Public/Private)

Tailor Shop

Telemarketing Agency (C)

Temporary Outdoor Retail Sales/Commercial Promotion (C)

• Theater (C)

• Tool Rental (Indoor Storage) (C)

• Travel Agency

Travel Bureau or Travel Consultant

Utility Distribution Line Variety Store
Vecerinarian (Indoor Kennels) (C)
Video Rental/Seles

Permitted uses

Justin J. Clark
972-827-8902
JustinC@moteandassociates.com

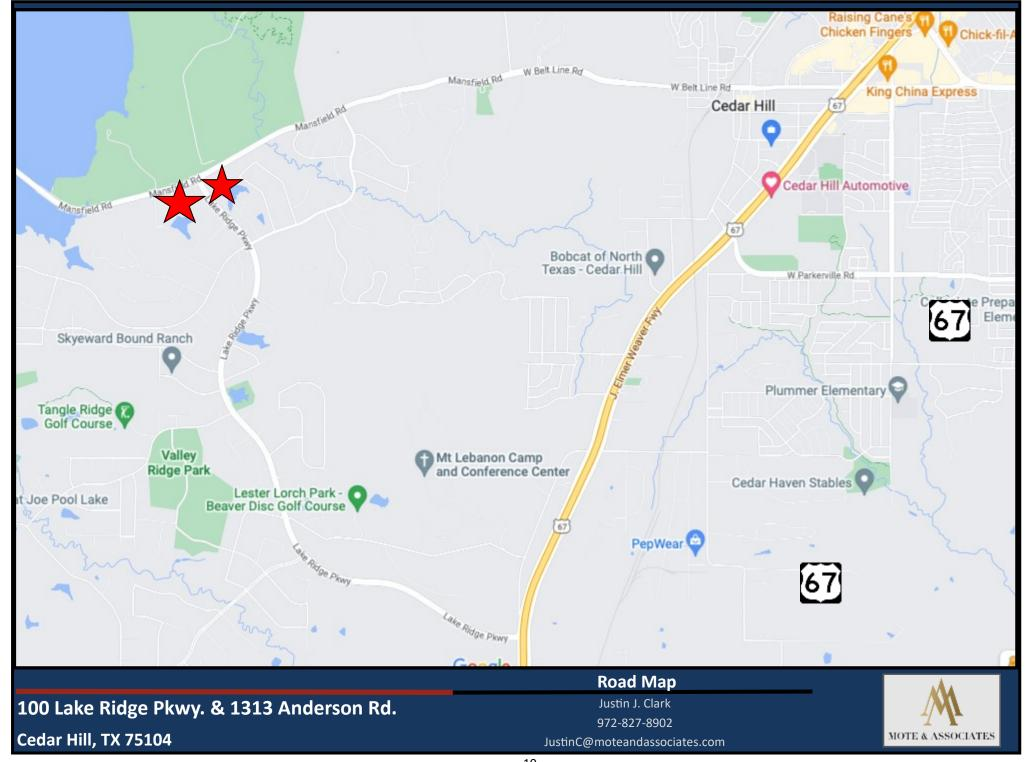


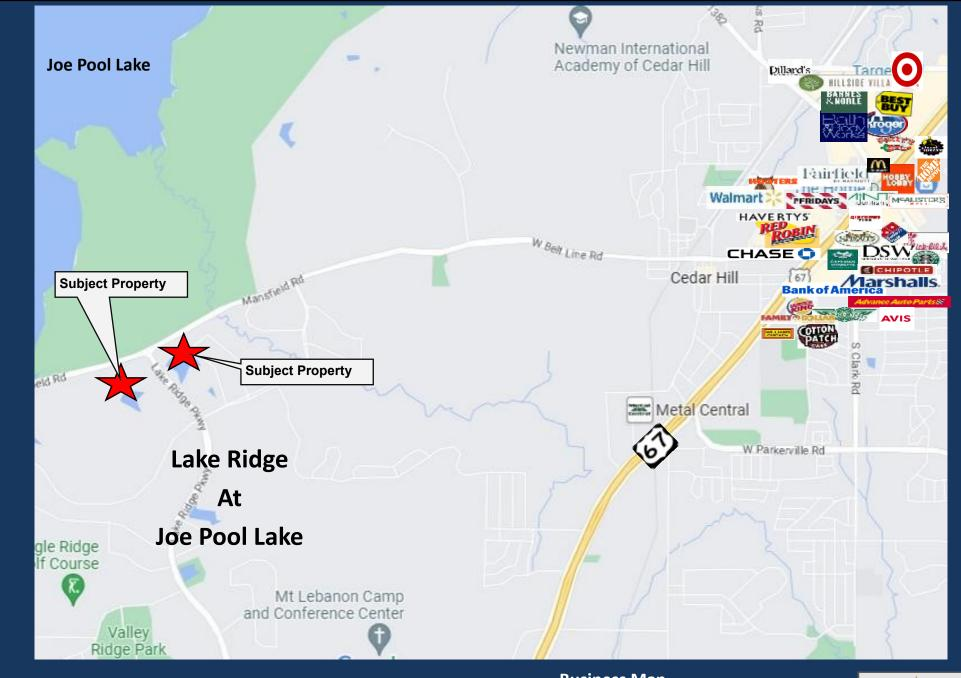
100 Lake Ridge Pkwy. & 1313 Anderson Rd. Cedar Hill, TX 75104



100 Lake Ridge Pkwy. & 1313 Anderson Rd. Cedar Hill, TX 75104



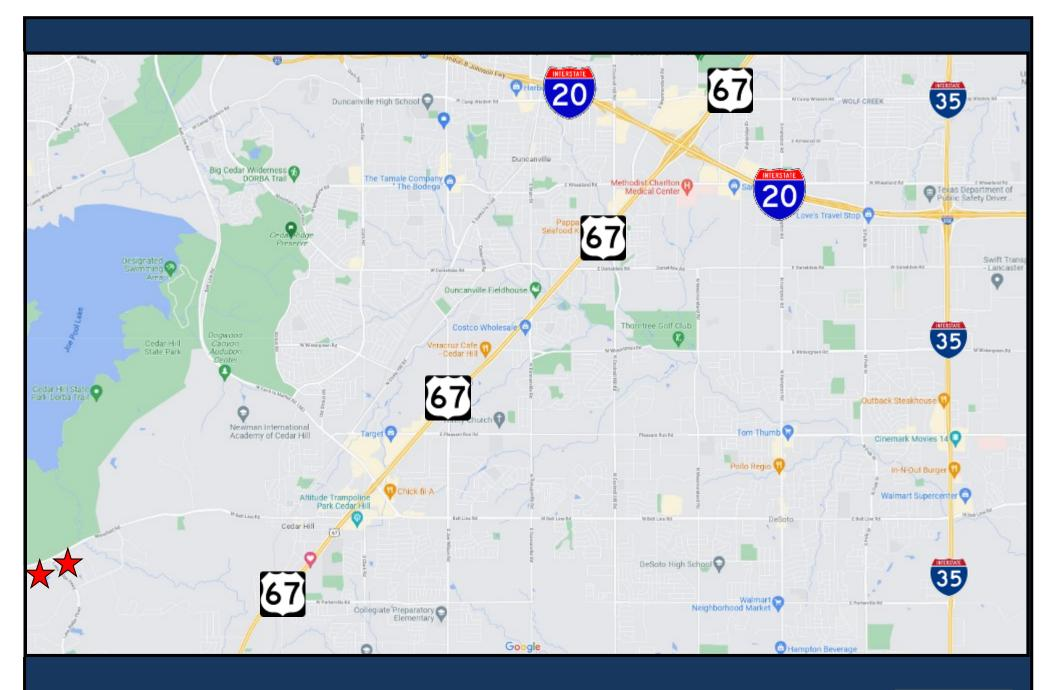




Business Map

100 Lake Ridge Pkwy. & 1313 Anderson Rd. Cedar Hill, TX 75104

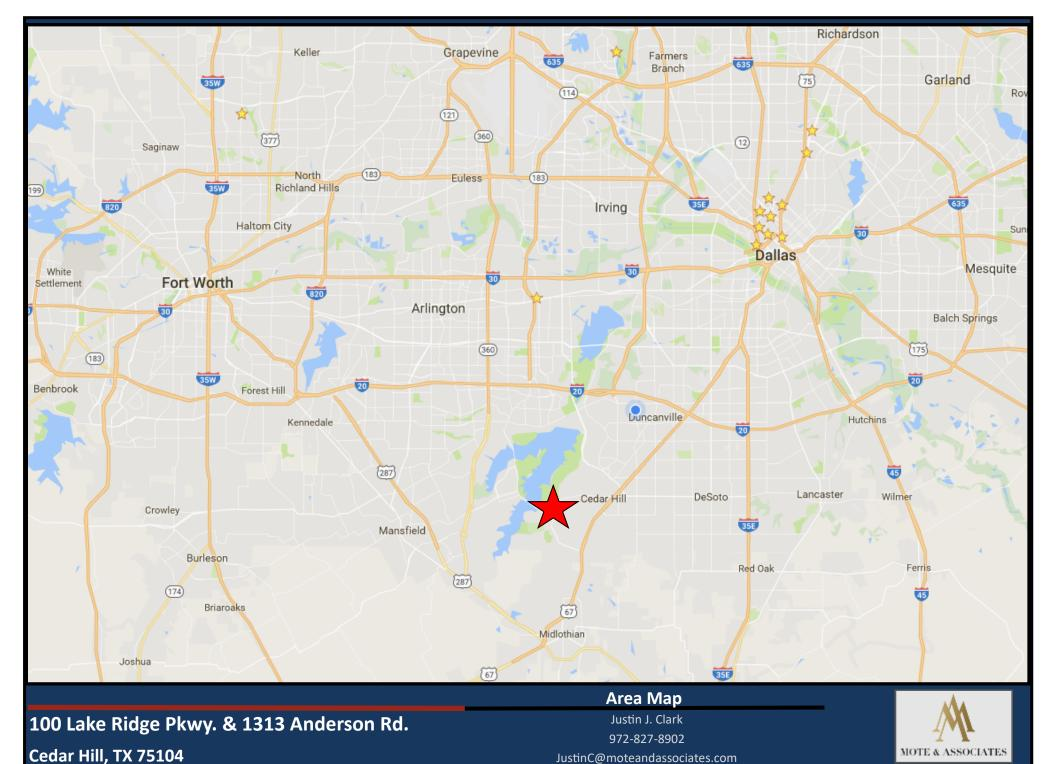




Area Map

100 Lake Ridge Pkwy. & 1313 Anderson Rd. Cedar Hill, TX 75104





JustinC@moteandassociates.com

Households				Population			
	1 mile	5 mile	10 mile		1 mile	5 mile	10 mile
2010 Households	443	25,668	173,840	2010 Population	1,283	78,083	522,729
2022 Households	515	33,231	202,119	2010 Population	1,200	76,063	322,729
2027 Household Projection	526	35,111	213,767	2022 Population	1,497	101,415	610,179
Annual Growth 2010-2022	1.1%	2.5%	1.4%	2027 Population Projection	1,527	107,268	646,018
Annual Growth 2022-2027	0.4%	1.1%	1.2%	Annual Growth 2010-2022	1.4%	2.5%	1.4%
Owner Occupied Households	487	28,054	148,561	Annual Growth 2022-2027	0.4%	1.2%	1.2%
Renter Occupied Households	39	7,057	65,206	Median Age	42.6	34.4	34.2
Avg Household Size	2.9	3	3	Dachalaria Dagrad ar Highar	429/	35%	27%
Avg Household Vehicles	3	2	2	Bachelor's Degree or Higher	43%	35%	21%
Total Specified Consumer Spen	\$23.2M	\$1.3B	\$6.8B	U.S. Armed Forces	0	162	399
Income				Consumer Spending			
	1 mile	5 mile	10 mile	Education & Daycare			

\$92,193 Avg Household Income \$146,914 \$110,267 \$116,071 \$91,844 \$73,572 Median Household Income < \$25,000 19 2,626 25,695 \$25,000 - 50,000 59 4,766 38,897 \$50,000 - 75,000 79 5,804 38,696 \$75,000 - 100,000 68 5,075 30,231 \$100,000 - 125,000 4,038 22,183 \$125,000 - 150,000 37 3,668 16,636 \$150,000 - 200,000 87 4,253 16,864 \$200,000+ 115 3,001 12,917

Education & Daycare
Health Care
Transportation & Maintena...
Household
Food & Alcohol
Entertainment, Hobbies & ...
Apparel
\$50M \$150M \$250M \$350M \$450M

Demographics

100 Lake Ridge Pkwy. & 1313 Anderson Rd. Cedar Hill, TX 75104





Information About Brokerage Services

Texas law requires all real estate licensees to give the following information about brokerage services to prospective buyers, tenants, sellers and landlords.

TYPES OF REAL ESTATE LICENSE HOLDERS:

- A BROKER is responsible for all brokerage activities, including acts performed by sales agents sponsored by the broker.
- A SALES AGENT must be sponsored by a broker and works with clients on behalf of the broker.

A BROKER'S MINIMUM DUTIES REQUIRED BY LAW (A client is the person or party that the broker represents):

- Put the interests of the client above all others, including the broker's own interests;
- Inform the client of any material information about the property or transaction received by the broker,
- Answer the client's questions and present any offer to or counter-offer from the client; and
- Treat all parties to a real estate transaction honestly and fairly.

A LICENSE HOLDER CAN REPRESENT A PARTY IN A REAL ESTATE TRANSACTION:

AS AGENT FOR OWNER (SELLER/LANDLORD): The broker becomes the property owner's agent through an agreement with the owner, usually in a written listing to sell or property management agreement. An owner's agent must perform the broker's minimum duties above and must inform the owner of any material information about the property or transaction known by the agent, including information disclosed to the agent or subagent by the buyer or buyer's agent.

AS AGENT FOR BUYER/TENANT: The broker becomes the buyer/tenant's agent by agreeing to represent the buyer, usually through a written representation agreement. A buyer's agent must perform the broker's minimum duties above and must inform the buyer of any material information about the property or transaction known by the agent, including information disclosed to the agent by the seller or seller's agent.

AS AGENT FOR BOTH - INTERMEDIARY: To act as an intermediary between the parties the broker must first obtain the written agreement of each party to the transaction. The written agreement must state who will pay the broker and, in conspicuous bold or underlined print, set forth the broker's obligations as an intermediary. A broker who acts as an intermediary:

- Must treat all parties to the transaction impartially and fairly;
- May, with the parties' written consent, appoint a different license holder associated with the broker to each party (owner and buyer) to communicate with, provide opinions and advice to, and carry out the instructions of each party to the transaction.
- Must not, unless specifically authorized in writing to do so by the party, disclose:
 - that the owner will accept a price less than the written asking price;
 - that the buyer/tenant will pay a price greater than the price submitted in a written offer; and
 - any coincidental information or any other information that a party specifically instructs the broker in writing not to disclose, unless required to do so by law.

AS SUBAGENT: A license holder acts as a subagent when aiding a buyer in a transaction without an agreement to represent the buyer. A subagent can assist the buyer but does not represent the buyer and must place the interests of the owner first.

TO AVOID DISPUTES, ALL AGREEMENTS BETWEEN YOU AND A BROKER SHOULD BE IN WRITING AND CLEARLY ESTABLISH:

- The broker's duties and responsibilities to you, and your obligations under the representation agreement.
- Who will pay the broker for services provided to you, when payment will be made and how the payment will be calculated.

LICENSE HOLDER CONTACT INFORMATION: This notice is being provided for information purposes. It does not create an obligation for you to use the broker's services. Please acknowledge receipt of this notice below and retain a copy for your records.

Mote and Associates, Inc.	365221	bmote@moteandassociates.com	(972)296-2856
Ligstineti Claker /Broker Firm Name or	License No.	Emall	Phone
Primary Assumed Business Name William A. Mote	142195	bmote@moteandassociates.com	(972)296-2856
Designated Broker of Firm	License No.	Email	Phone
Same as above			
Licensed Supervisor of Sales Agent/ Associate	License No.	Email	Phone
Justin J. Clark	663653	justinc@moteandassociates.com	(972)296-2856
Sales Agent/Associate's Name	License No.	Emall	Phone

Regulated by the Texas Real Estate Commission

Information available at www.trec.texas.gov

Information About Brokerage Services

100 Lake Ridge Pkwy. & 1313 Anderson Rd. Cedar Hill, TX 75104

